



Aeon Metals Limited

ABN 91 121 964 725

Level 7, 88 Pitt Street, Sydney, NSW 2000, Australia

P.O. Box 8155, Gold Coast MC. Qld 9726, Australia

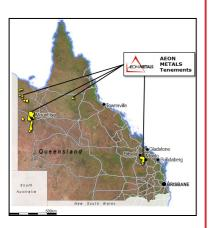
P: +61 2 9232 2298

W: aeonmetals.com.au E: info@aeonmetals.com.au

ASX Code - AML

Shares on Issue: 673m Share Price: \$0.20 Market Capitalisation: \$134m Cash (31 March 2019): \$2.6m

All mineral resources projects located in Queensland:



Further Step-Out Success West Of Amy

Aeon Metals Ltd ("Aeon" or "the Company") is pleased to provide a further update on the progress of drilling at the Company's 100%-owned Walford Creek Project.

Significant new results include copper-cobalt assays for four RC holes drilled approximately 2km west of the Amy Resource boundary, and mineralised intercepts in two RC step-out holes drilled a further 500m to the west.

HIGHLIGHTS

- Six RC holes now completed west of the current Amy Resource boundary with all holes intersecting the PY3 mineralisation.
- Assay results for the first four holes received with a best intersection of 7m @ 0.80% Cu and 0.13% Co from 93m (including 3m @ 1.31% Cu, 0.25% Co and 22gt Ag from 97m).
- Two step-out RC holes 500m further west have also intercepted the PY3 unit at approximately 20m below surface.
- Mineralised PY3 has now been identified over a total distance of approx.
 12.5km at Walford Creek, extending from the eastern end of Vardy through to the two recent step-out holes.
- Further RC and diamond drill assays pending.

Initial RC exploration drilling has focused on an area that is approximately 12.0-12.5km from the eastern end of the currently planned Vardy pit design and approximately 2.0-2.5km west of the Amy Resource boundary (see Figure 1). Six RC holes have now been completed in this area to locate the Fish River Fault ("FRF") and identify the prospective stratigraphic horizons.

Intersection of copper, zinc and lead sulphides in two of the first four RC holes drilled in this area was previously announced in Aeon ASX release dated 13 June 2019, *Mineralised PY3 Defined In Drilling West of Amy*. Assay results for all of these four holes have now been received and are detailed in Appendix 1.

Best intersections include:

- WFDH435: 4m @ 0.31% Cu, 0.23% Co, 0.36% Zn and 19g/t Ag from 115m
- WFDH437: 7m @ 0.80% Cu, 0.13% Co, 0.20% Zn and 13g/t Ag from 93m
 Including, 3m @ 1.31% Cu, 0.25% Co and 22g/t Ag from 97m

Two step-out RC holes have also now been completed approximately 500m further west of the initial four holes, in order to test for the continuation of mineralisation along strike. These two holes, WFDH463 and

WFDH464, intercepted the PY3 unit at approximately 20m below surface. The chip samples from these two holes show similar sulphide minerals to the initial four holes.

The intercepts in these two holes extend the mineralised PY3 at Walford Creek by a further 500m to over 12.5km. Assay results from these holes are expected to be received in early August.

A systematic approach of stepping out in 200m intervals west along strike has been incorporated into the drilling plan. Aeon is optimistic on the potential for the mineralised PY3 to continue westwards.

Approximately 21 diamond drill holes have also been completed since mid-May, with 19 core samples already submitted to the lab and awaiting assay results. The initial focus of diamond drilling activity has been on the priority work for the PFS.

Assay results from both RC and diamond drilling will be announced as they become available.

Aeon is also pleased to advise that the new 3D interactive video animation of its Walford Creek Project Resource has been updated to include the 2019 drill strings. A link to this interactive video can be found on the Aeon website (www.aeonmetals.com.au).

For investors, please contact:

Hamish Collins, Managing Director

For media, please contact:

Michael Vaughan Fivemark Partners +61 422 602 720

ÆON METALS

Competent Persons Statement

The information in this report that relates to Exploration Results for the Walford Creek Deposit is based on information compiled by Mr. Dan Johnson who is a Member of the Australian Institute of Geoscientists and who has sufficient experience relevant to the style of mineralisation and type of deposit under consideration and to the activity which he is undertaking to qualify as a Competent Person as defined in the 2012 Edition of the Australasian Code for Reporting of Exploration Results, Mineral Resources and Ore Reserves (the "JORC Code"). Mr. Dan Johnson is a full-time employee of Aeon Metals Limited and consents to the inclusion in the presentation of the Exploration Results in the form and context in which they appear.

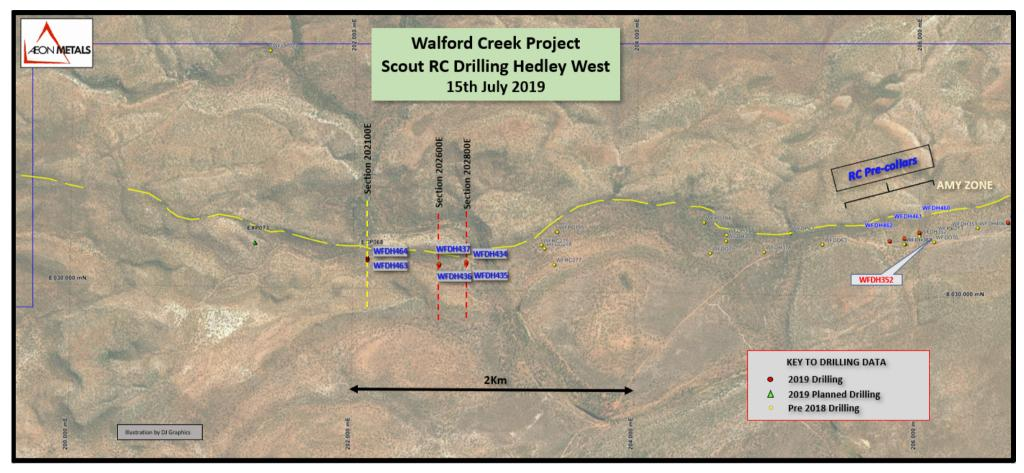


Figure 1: Map shows location of RC holes WFDH434, WFDH435, WFDH436, WFDH437, WFDH463 and WFDH464 ~2km west of Amy Resource.

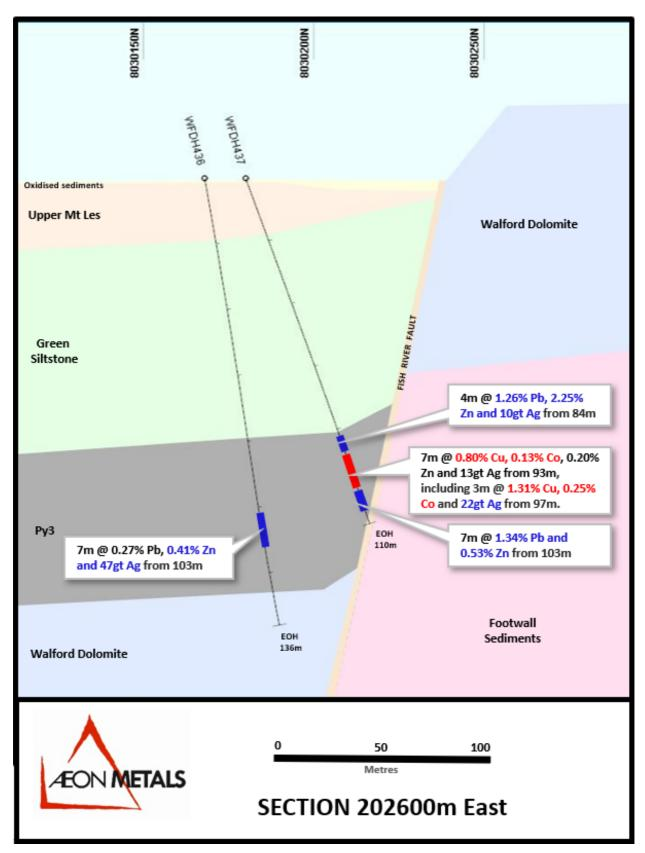


Figure 2: Section 202600E shows RC holes WFDH436 and WFDH437.

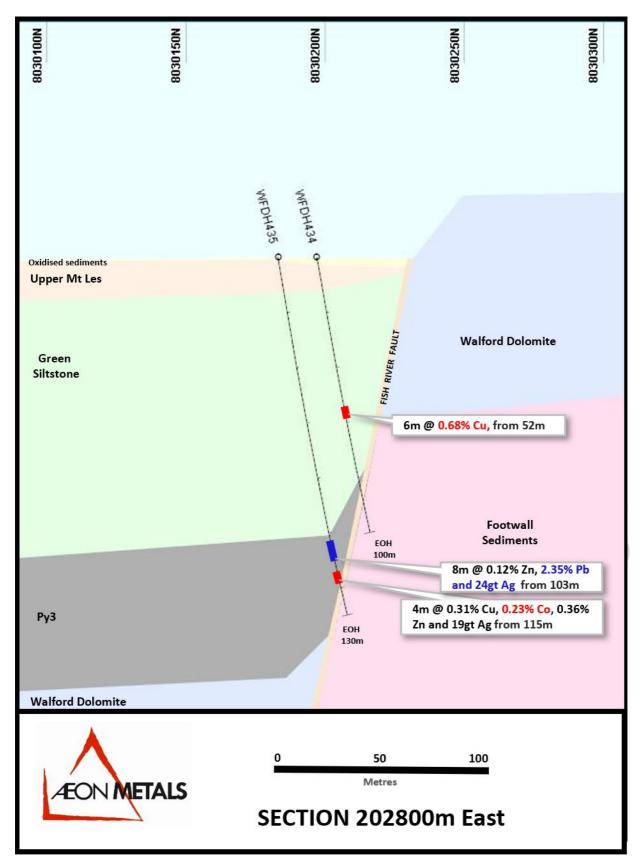


Figure 3: Section 202800E shows RC holes WFDH434 and WFDH435.

APPENDIX 1: TABLE OF SIGNIFICANT WESTERN EXPLORATION RESULTS - 2019 DRILLING

Hala Na	Fastina	Nouthing	AZI	Dips	Interse	ect	From	То	Cu	Co	Pb	Zn	Ag
Hole No. Easting		Northing	degrees	degrees	m		m	m	%	%	%	%	g/t
WFDH434	202803	8030197	355	-80.00	6		52	58	0.68	-	-	-	-
			·										
WFDH435	202800	8030183	355	-80.00	8		103	111	-	-	2.35	0.12	24
			·		And	4	115	119	0.31	0.23	-	0.36	19
WFDH436	202607	8030168	355	-80.00	7		103	109	-	-	0.27	0.41	47
WFDH437	202611	8030180	355	-70.00	4		84	88	-	-	1.26	2.25	10
					And	7	93	100	0.80	0.13	-	0.20	13
					Incl	3	97	100	1.31	0.25	-	-	22
					And	7	103	110	-	-	1.34	0.53	6



JORC Code, 2012 Edition – Table 1 Walford Creek

Section 1 Sampling Techniques and Data

(Criteria in this section apply to all succeeding sections.) Criteria **JORC Code explanation** Commentary Sampling Nature and quality of sampling (eg WMC: 1986-1994 completed diamond cut channels, random chips, or core and RC drilling on nominal 400 x techniques specific specialised industry standard 40m grid spacing. The holes were measurement tools appropriate to generally drilled vertically the minerals under investigation, appropriately target the stratabound such as down hole gamma sondes, Pb-Zn mineralisation. procedures were in line with industry or handheld XRF instruments, etc). These examples should not be taken standards of the day (as documented in as limiting the broad meaning of historic reports); all RC drilling was sampling. sampled at 1m intervals and drill core was split/sawn into approximately 1m Include reference to measures taken half-core samples. All samples were to ensure sample representivity and analysed in-house by Atomic the appropriate calibration of any Absorption Spectrometry. measurement tools or systems used. Aspects of the determination of Copper Strike: 2004-2005 RC drilling mineralisation that are Material to was completed to infill the existing grid by WMC. RC drilling was used to obtain the Public Report. continuous 1m samples. Dry samples • In cases where 'industry standard' were split at the rig and wet samples work has been done this would be relatively simple (eg 'reverse speared. Approximately 2kg samples were weighed, dried, crushed and circulation drilling was used to pulverised at a commercial laboratory obtain 1 m samples from which 3 kg for analysis by four-acid digest with an was pulverised to produce a 30 g ICP finish. charge for fire assay'). In other cases Aston to Aeon: 2010-2018 infill and more explanation may be required, extension diamond drilling with some such as where there is coarse gold RC good that has inherent sampling precollars; quality predominantly HQ core was obtained problems. Unusual commodities or from which 1m sawn half-core samples mineralisation types (eg submarine were collected and weighed, dried, nodules) may warrant disclosure of detailed information. crushed and pulverised at a commercial laboratory for analysis by four-acid digest with an ICP finish. Drill core sample recoveries were recorded in the database. All above grade (termed Ore Grade) were assayed as such via OG62 four-acid digest by ALS. Drill core sample recoveries were recorded in the database. 2016 saw metallurgical samples taken using quarter cut HQ core and limited PQ.

Aeon 2018: Genalysis Laboratory being used. Technique employs 4-acid digest with ICP finish and ore grade via four-

- acid digest (termed 4AH/OE by Intertek Genalysis).
- Where RC sampling has been undertaken, mostly for pre-collars to diamond drill holes, Aeon has utilised a riffle splitter attached to a cyclone. Any wet samples were duly noted and the majority of RC ceased where the samples became wet. Limited RC sampling undertaken through ore zones. RC predominantly used to provide pre-collar for Diamond OR in some cases used to close off section as a back hole.
- Where half HQ core taken for metallurgical analysis, the half core is quarter cut for assaying.

Drilling techniques

 Drill type (eg core, reverse circulation, open-hole hammer, rotary air blast, auger, Bangka, sonic, etc) and details (eg core diameter, triple or standard tube, depth of diamond tails, face-sampling bit or other type, whether core is oriented and if so, by what method, etc).

- 1986 to 1994 WMC: 45 Diamond holes 12,735m & 49 RC holes 3,678m; NQ & minor BQ Diamond drilling and RC, no mention of core orientation in any historic WMC report.
- 2004 to 2005 Copper Strike: 30 Reverse Circulation ("RC") holes 3,162m; RC drilling bit type/size not reported by CSE.
- 2010 to 2012 Aston Metals: 92
 Diamond holes 14,929m; HQ Triple
 Tube Diamond drilling with some RC
 pre-collars. Core oriented, where
 possible, by Reflex ACT tool and
 structural data recorded in the
 database.
- 2014 Aeon Metals Limited: 19 RC, RCDD and DD (Diamond) holes completed for 6021m. HQ Triple Tube Diamond drilling with some RC precollars. Core oriented, where possible, by Reflex ACT 111 tool and structural data recorded in the database.
- In 2015 3 RC DD holes were completed for 871m at Walford.
- Between 2016 to 2018 Aeon Metals Limited completed further RC, RC precollar and DD. Minor PQ undertaken in 2016. The DD has been predominantly HQ Triple tube diamond drilling. Core oriented, where possible, by Reflex ACT 111 tool and structural data recorded in

the database. 2016 = 4030m - 28 holes 2017 = May/June = 4487.15m Sept/Oct =2378.5m = 6865.65m - 48 holes 2018 = 36.032m - 147 holes

Drill sample • recovery

- Method of recording and assessing core and chip sample recoveries and results assessed.
- Measures taken to maximise sample recovery and ensure representative nature of the samples.
- Whether a relationship exists between sample recovery and grade and whether sample bias may have occurred due to preferential loss/gain of fine/coarse material.
- WMC: No known written record (however, any core loss intervals were recorded graphically in geological logs).
- Copper Strike: No written record. Copper strike have noted some areas of poor sample recovery through mineralised zones due to high water pressure, but noted that grades were comparable to WMC diamond drilling and therefore assumed any bias based on drilling technique and / or sample type was low.
- Aston and Aeon Metals: HQ Triple Tube drilling to improve recovery. Generally >90%; lower recoveries can in some cases be associated with higher mineral grades attributed to hydrothermal brecciation & dissolution in the Dolomite Unit rather than drilling or sampling practice.
- 2014 recoveries are considered to be better than 2012 recoveries.
- 2016 recoveries are considered the same or better than 2014. Shallow holes close to the fault generally have poorer recoveries.
- Recoveries of sample in the 2017 and 2018 have been similar and are considered good with greater than 90% recovery achieved for all drilling.

Logging

- Whether core and chip samples have been geologically and geotechnically logged to a level of detail to support appropriate Mineral Resource estimation, mining studies and metallurgical studies.
- Whether logging is qualitative or quantitative in nature. Core (or costean, channel, etc) photography.
- The total length and percentage of the relevant intersections logged.
- WMC: Detailed hard-copy lithological logging of all holes transcribed by AML into an Access Database with a full set of logging codes acquired from BHP Billiton. Core photographs were taken but could not be recovered from the data archives. A few core photographs were made available to AML as scans.
- Copper Strike: Digital logging of all holes loaded into AML's Access database with a full set of logging codes

- acquired from Copper Strike. No chip tray photographs were made available.
- Aston and Aeon: Detailed digital geological and geotechnical logging of all holes with a full set of logging codes transcribed into an Access database; full set of core photographs.
- All logging has been converted to quantitative codes in the Access database.
- All relevant intersections were logged.

Sub-sampling techniques and sample preparation

- If core, whether cut or sawn and whether quarter, half or all core taken.
- If non-core, whether riffled, tube sampled, rotary split, etc and whether sampled wet or dry.
- For all sample types, the nature, quality and appropriateness of the sample preparation technique.
- Quality control procedures adopted for all sub-sampling stages to maximise representivity of samples.
- Measures taken to ensure that the sampling is representative of the in situ material collected, including for instance results for field duplicate/second-half sampling.
- Whether sample sizes are appropriate to the grain size of the material being sampled.

- WMC: Split/sawn half core under geological control and no record for RC; 1m RC samples and half core samples of typically 1m, but as small as 0.25m sent for in-house lab assay.
- Copper Strike: Dry RC samples were riffle split and wet samples speared; 1m samples (of approximately 2kg) sent to commercial laboratory with appropriate sample prep process.
- Aston and Aeon: Company procedures for core handling documented in a flow sheet; sawn half core under geological 1m samples sent control; commercial laboratory with appropriate sample prep. Company procedure for RC sample handling documented in flow-sheet; bulk 1m samples in most cases rotary split from rig with only some riffle split; sample dried, crushed and pulverised to appropriate levels; use of field duplicates and quarter core checks were completed and indicated comparable results with the original samples.
- In 2016 PQ and HQ core were collected for metallurgical samples. In 2017 and 2018, all mineral zones where it is considered that those zones will end up in the resource have been sampled for metallurgy. Sawn half core and limited quarter core has been submitted for various metallurgical testing, from mineralised intervals. The remaining half core sawn and quarter section samples have been sent for multielement analysis at ALS in 2016 and 2017 and Genalysis in 2018.

- All sampling methods and sample sizes are deemed appropriate.
- Sampling in 2017 and 2018 was conducted in the same manner as previous years.

Quality of assay data and laboratory tests

- The nature, quality and appropriateness of the assaying and laboratory procedures used and whether the technique is considered partial or total.
- For geophysical tools, spectrometers, handheld XRF instruments, etc, the parameters used in determining the analysis including instrument make and model, reading times, calibrations factors applied and their derivation, etc.
- Nature of quality control procedures adopted (eg standards, blanks, duplicates, external laboratory checks) and whether acceptable levels of accuracy (ie lack of bias) and precision have been established.

- WMC: In-house analysis by Atomic Absorption Spectrometry (digest recorded as PBKRS) as cited in annual reports of the day by WMC. The relevant QA/QC was not reported and the drill core is no longer available.
- Copper Strike: Appropriate analytical method using a 4-acid digest with ICP finish with ore grade analysis for Cu, Pb, Zn & Ag. Assaying was carried out by ALS, an accredited laboratory. CSE did not make use of any standards or run duplicate samples for QA/QC. Aston metals drilled 4 HQ Triple Tube diamond core twin holes with comparable results.
- Aston and Aeon pre-2017: analytical procedure documented as a flow-sheet; Appropriate analytical method using a 4-acid digest with ICP finish. Ore grade analysis for Cu, Pb, Zn & Ag by OG62 method. Assaying was carried out by ALS, an accredited laboratory. Extensive QA/QC programme with standards, blanks, laboratory duplicates & secondary lab checks. Acceptable outcomes.
- Aeon 2017: analytical procedure documented as a flow-sheet; Appropriate analytical method using a 4-acid digest with ICP finish. Ore grade analysis, where appropriate, for Cu, Pb, Zn, Ag, S and As by 4AH/OE. Assaying was carried out by Intertek Genalysis, an accredited laboratory. Extensive QA/QC as above.
- All assay methods for both Aston and Aeon were appropriate at the time of undertaking.
- Aeon has continued to undertake QA/QC including undertaking check analysis at a secondary laboratory.

sampling and assaying

- Verification of The verification of significant intersections by either independent or alternative company personnel.
 - The use of twinned holes.
 - Documentation of primary data, data entry procedures, data verification, data storage (physical and electronic) protocols.
 - Discuss any adjustment to assay data.
- WMC: Hardcopy sampling and assay data has been compared with recent drilling work by Aston and Aeon. Aeon considers the data reliability to be reasonable.
- Copper Strike: Aston twinned 4 CSE holes to assess grade repeatability and continuity; results are comparable. All samples were submitted to an accredited laboratory, ALS. 1 hole was removed from the database because the geological logging and assay results appeared significantly at odds with several surrounding holes.
- Aston: Site visit to review core confirms mineral intercepts; Twinned holes (4) to test RC drilling by Copper Strike; results are comparable. Aeon have core handling procedures as flowsheets.
- Aeon: Site visit by H&SC to review core confirms mineral intercepts;
- Aeon using same core handling procedures, including similar data entry and logging as previous with same codes.
- Aeon database managed by Elemental Exploration Pty Ltd using GEOBANK with all final data stored off site.
- The spacing of drill holes is considered appropriate with closer spacing and in some cases crossing holes undertaken in 2018 confirming grades in previous holes.

Location data points

- Accuracy and quality of surveys used to locate drill holes (collar and downhole surveys), trenches, mine workings and other locations used in Mineral Resource estimation.
- Specification of the grid system used.
- Quality and adequacy of topographic control.
- WMC: Survey pickup of collar locations by EDM in 1992 and tied to the datum grid point at drillhole WFDD1. The precision of pickups was ±100mm with respect to the datum on average. Downhole survev method recorded; database contains azimuth and dip readings every 30-50m.
- Copper Strike: Drill hole location and orientation data determined by CSE staff. Collars were buried and therefore validation by subsequent Companies was not possible. Downhole survey methods were not recorded; database contains azimuth and dip

- readings based on collar and end of hole measurement.
- Aston: DGPS on all AML holes in MGA94
 Zone 54 grid projection by MH Lodewyk
 Surveyors, Mount Isa. AML also had
 WMC drill hole collar locations
 validated by DGPS with good accuracy.
 Down hole surveys were taken every
 30m by REFLEX, EZI-SHOT.
- A detailed Digital Elevation Model (DEM) was generated by David McInnes, consulting geophysicist, as part of the process of developing the 2010 3D geological model. The DEM was generated using a combination of data from the drillhole collars (DGPS), the WMC Gravity survey (with a 3cm accuracy), with variable data point spacing of 100x100m – 500x500m, and high-resolution satellite data with an estimated 80m accuracy.
- Aeon: DGPS on all previous Aeon drill holes in MGA94 Zone 54 grid projection by MH Lodewyk Surveyors, Mount Isa in September 2014. 2016 holes have been picked up by DGPS by D Ericson at Diverse Surveyors, Mt Isa. Down hole surveys were generally taken every 30m by REFLEX (ACT 111) EZI-SHOT or as ground conditions permitted.
- Aeon has undertaken independent survey work to locate all 2017 and 2018 drill holes using a DGPS.
- Additional surveying of surrounding hills to the deposit has provided further new data in 2018 and has confirmed previously located baseline survey sites.

Data spacing • and distribution •

- Data spacing for reporting of Exploration Results.
- Whether the data spacing and distribution is sufficient to establish the degree of geological and grade continuity appropriate for the Mineral Resource and Ore Reserve estimation procedure(s) and classifications applied.
- Whether sample compositing has been applied.
- Drillhole section spacing is nominally 25m to 50m in the eastern sections of the deposit known as Vardy becoming 50m or greater in Marley west of Vardy. In Amy west of Marley, hole spacing is often greater than 100m between sections with only limited cases where it is less than that. On section spacing is approximately between 20m to 80m in Vardy and most of Marley. 100m spacing is considered appropriate for

- geological continuity, 50m spacing allows for reasonable assessment of grade continuity. 25m by 20m can lead to measured status depending on continuity of both geology and grade.
- Some holes have encroached closer than the nominal 25m by 20m due to hole deviation and also the necessity to relocate holes around geographical features and or vegetation.
- Very limited sample compositing undertaken.

Orientation of data in relation to geological structure

- Whether the orientation of sampling achieves unbiased sampling of possible structures and the extent to which this is known, considering the deposit type.
- If the relationship between the drilling orientation and the orientation of key mineralised structures is considered to have introduced a sampling bias, this should be assessed and reported if material.
- Drilling generally achieved a high angle of intercept with stratabound mineralisation and acceptable angles of intersection with structurally controlled mineralisation closer to the Fish River Fault. There is local variation of intercept due to geologically logged folding in the deposit.
- Any mineralisation related directly to structures with the same strike and dip of the Fish River Fault, has been intersected at a moderate angle.
- A broad alteration zone (with variable mineralisation) associated with both the stratabound mineral and the mineral proximal to the Fish River Fault has been intersected at reasonable angles.
- Drilling orientations are considered appropriate with no obvious bias. Holes have been steepened in the case of the most recent drilling and the angle of intercept is considered appropriate.

Sample security

- The measures taken to ensure sample security.
- WMC: All assaying in-house. No documentation available on sample security.
- Copper Strike: All assaying completed by ALS Townsville. No documentation available on sample security.
- Aston and Aeon: RC chip samples in calico bags are sealed in polyweave bags. Drillcore is contained in lidded core trays, strapped down and transported by a dedicated truck to Mount Isa. The core is cut and sampled by company employees in the Mount Isa core yard and sent directly to ALS

Mount Isa where assaying completed. After analysis all samples are returned to Isa, stored in a lock up shed and digitally archived. Core is stored in Mount Isa in a lock up shed. Previously sections of massive sulphide were kept in secure cool storage. Aeon - recent core crush of -9mm has been kept in cryovac bags with a nitrogen flush prior to sealing. This is aimed at eliminating the requirement to use cold storage for the core. The remaining core is stacked on pallets and then plastic wrapped prior to storage in a covered shed out of the weather. Visual inspection of drill core continues to show that assay grades match mineral assay distribution.

- 2016, 2017 and 2018 Metallurgical samples comprised sawn quarter/half core completed at an appropriate facility in Mt Isa by Aeon personnel. Core was then bagged and cryovac using nitrogen to expel oxygen and then protected in Mt Isa prior to use in test work at other secure sites including at ALS.
 - All drillcore in core trays is wrapped in plastic and strapped to pallets on site at Walford and before transport to Mt Isa either Aeon personnel in appropriate vehicles or via the local transport company from Doomadgee. This transport of core is considered satisfactory.

The results of any audits or reviews reviews of sampling techniques and data.

- WMC: Data transcribed from historic reports and subsequently validated by Aston with no material inconsistencies evident.
- Copper Strike: Supplied digital database checked by Aston against hard copy with no material discrepancies found.
- Aston: All data checked and validated prior to loading into the internal database by Aston geologists and external database managers. As part of process of developing geological model Aston reviewed all of the recent and historic data and

Audits

- consider it suitable for the purposes of resource estimation. A QA/QC audit by ALS found no major discrepancies in the assay data.
- Aeon all data now being received has undergone the same validation as used previously by Aston.
- A substantial QA/QC review has been completed by H&S Consultants as part of the resource estimate undertaken previously.
- QA/QC work continues to be undertaken by an independent database consultant and checked by both Aeon personnel and by the independent Resource geologist.
- Check analysis undertaken by ALS in 2018.

Section 2 Reporting of Exploration Results

(Criteria listed in the preceding section also apply to this section.)

Criteria **JORC Code explanation** Commentary Mineral Type, reference Walford Creek is located wholly within EPM 14220. tenement and The EPM is located 65km west-northwest of name/number, land tenure location and Doomadgee township and 340km north-northwest status of Mount Isa. ownership including agreements or Following a transfer of title (dated 12 March 2013) material issues with EPM 14220 is held 100% by Aeon Walford Creek third parties such as Limited formerly Aston Metals (Qld) Limited and the joint ventures, previous Joint Venture Agreements no longer apply. partnerships, The tenement currently consists of 41 sub-blocks. overriding royalties, The tenement is a granted Exploration Permit for native title interests, Minerals and no known impediments exist. historical sites, As it currently stands, no Native Title claim is in wilderness or national existence over EPM 14220, however AML continue park and to operate under the premises of the previous environmental agreements negotiated with the Carpentaria Land settings. Council Aboriginal Corporation "CLCAC" representing • The security of the the Waanyi and Gangalidda-Garawa peoples and tenure held at the signed prior to commencement of exploration. time of reporting along with any known impediments to obtaining a licence to operate in the area. **Exploration** Acknowledgment and Numerous companies have explored within the done by other appraisal of tenement area, largely concentrating on the parties exploration by other discovery of a significant stratabound lead-zinc parties. system.

- More recently, companies have been focused on targeting copper mineralisation in the hanging wall of the Fish River Fault.
- All exploration is considered to have been completed to a reasonable standard by experienced companies in a professional manner. Most exploration work has been appropriate but there are minor issues on historic documentation.
- Previous exploration of the Walford Creek Prospect is summarised below:

1984-1996 WMC

Re-evaluation of the Walford Creek area resulting in a major exploration program targeting Pb-Zn mineralisation near the Fish River Fault:

- Systematic grid-based mapping, rock chip and soil sampling.
- Detailed Tempest EM and aeromagnetic survey; gravity survey, 600 line km of SIROTEM.
- 45 diamond and 49 percussion holes totalling approximately 16,500m of drilling on 400 and 800 m spaced drill hole fences.
- Isolated higher grade Pb-Zn-Cu-Ag intersections but no coherent economic Pb-Zn resource.
- Brief JV with MIMEX from 1995-1996. MIMEX completed CSAMT, EM and IP over 9 conceptual targets but no drilling.

2004-2006 Copper Strike

Exploration program targeting copper mineralisation at the Walford Creek Prospect in and along the Fish River Fault:

- A small RC drilling program was commenced in 2004 but curtailed prematurely due to the 2004-2005 wet season.
- A significant RC drill program was completed during 2005.
- 30 holes were drilled for a total of 3,162m, of which 60.7m was diamond cored.
- Estimation of an Inferred Mineral Resource for the Walford Creek Project of 6.5 million tonnes at 0.6% Cu, 1.6% Pb, 2.1% Zn, 25 g/t Ag and 0.07% Co.

2010 to 2012 Aston Metals Limited

Exploration undertaken by Aston followed on from the targeting approach adopted by Copper Strike in drilling along the Fish River Fault to test both the SEDEX lens and the associated copper/cobalt mineralisation close to the fault.

Aston Metals drilled a total of 92 Diamond holes 14,929m; HQ Triple Tube Diamond drilling with some RC pre-collars.

The 2012 Indicated and Inferred Resources of 48.3 million tonnes at 0.39% Cu, 0.83% Pb, 0.88% Zn, 20.4 g/t Ag and 731 ppm Co.

All subsequent work since June 2014 has been undertaken by Aeon Metals.

Geology

 Deposit type, geological setting and style of mineralisation.

- At the Walford Creek Prospect structurally controlled, vein/breccia hosted or replacement Cu ±
 Co mineralisation, with minor Pb-Zn-Ag and stratabound, diagenetic Pb-Zn-Ag ± Cu mineralisation, are hosted in dolomitic and argillaceous sediments of the Palaeoproterozoic Fickling Group, forming part of the Lawn Hill Platform stratigraphic sequence, along the east-west to east-northeast trending, steeply south-dipping Fish River Fault.
- The mineralisation typically occurs as early diagenetic sphalerite-galena-(chalcopyrite) to late epigenetic chalcopyrite-(galena-sphalerite) associated with three stacked massive pyrite lenses and talus, hydrothermal and tectonic breccias in the hanging wall of the Fish River Fault.
- Mineralisation shows affinities to both early sediment-hosted SEDEX-type and late Mississippi Valley-type mineralisation styles.
- The wide diversity of mineralisation styles reflects multiple events in a long-lived re-activated structural setting that originated as a growth fault.
- Further interpretation of the geological model is ongoing and views will reflect the geological teams assessment as both the database grows in size and as the results are interpreted.
- Recent re-interpretation also shows strong analogies to some Zambian style sediment hosted copper deposits where elevated copper in association with high cobalt values is often a characteristic.

Drill hole • Information

- information material to the understanding of the exploration results including a tabulation of the following information for all Material drill
- Exploration results have not previously been reported in the public domain as Aston Metals, the previous company, was privately listed.
- Information on the pre-2016 drill holes is included in the 2015 Resource Estimate Report.
- Summary Information pertaining to the completed
 2018 drilling holes is contained in the body of the

holes:

- easting and northing of the drill hole collar
- elevation or RL (Reduced Level – elevation above sea level in metres) of the drill hole collar
- dip and azimuth of the hole
- down hole length and interception depth
- hole length.
- If the exclusion of this information is justified on the basis that the information is not Material and this exclusion does not detract from the understanding of the report, the Competent Person should clearly explain why this is the case.

relevant ASX releases.

Data aggregation methods

- In reporting
 Exploration Results,
 weighting averaging
 techniques, maximum
 and/or minimum
 grade truncations (eg
 cutting of high grades)
 and cut-off grades are
 usually Material and
 should be stated.
- Where aggregate intercepts incorporate short lengths of high grade results and longer lengths of low grade results, the procedure used for such aggregation should be stated and some typical examples of such aggregations should be shown in

- Exploration results have not previously been reported in the public domain as Aston Metals, the previous company, was privately listed.
- Aeon has not undertaken any cutting of grades as it currently believes that all the grades received are an accurate reflection of the sampled interval.
- Aeon has maintained realistic intervals of dilution when stating mineralised intercepts, however further refinement of what are considered realistic mining widths will be understood following further resource calculations.
- Aeon has not taken to stating significant intercepts as metal equivalents.
- The reported resource estimates have a copper equivalent value included. This is based on the following information
- Exchange rate Aus\$/US\$ = 72.5

Metal	Price	Recovery (%)
Cu	US\$6,614/ tonne	92
Pb	US\$2,205/ tonne	24
Zn	US\$2,756/ tonne	46
Ag	US\$16/ ounce	50

	detail. • The assumptions used for any reporting of metal equivalent values should be clearly stated. • Co US\$45,000/tonne 68 • Copper equivalent formula = (0.92*Cu_pc) (0.09*Pb_pc)+(0.21*Zn_pc)+(0.0042*Ag_ppm) +(0.0005*Co_ppm)	+
Relationship between mineralisation widths and intercept lengths	 These relationships are particularly important in the reporting of Exploration Results. If the geometry of the mineralisation with respect to the drill hole angle is known, its nature should be reported. If it is not known and only the down hole lengths are reported, there should be a clear statement to this effect (eg 'down hole length, true width not known'). Exploration results have not previously be reported in the public domain as Aston Metals, t previous company, was privately listed. Drill hole angle relative to mineralisation has been compromise to accommodate the flat-lyi stratabound massive sulphide bodies with associat replacement breccias and the steeper dippi epigenetic mineralisation proximal to the Fish Riv from the fault are close to true width whereas t epigenetic and/or overprinting mineralisation intercepts can be apparent widths depending on d angle. This is modelled in the wireframes for t resource work. 	the inging ver
Diagrams	 Appropriate maps and sections (with scales) and tabulations of intercepts should be included for any significant discovery being reported These should include, but not be limited to a plan view of drill hole collar locations and appropriate sectional Appropriate maps showing the nature and extent the mineralisation are included in the 2013 Resour Estimation report by H&SC for all work prior to 201 Appropriate maps and sections have been provid for the 2016 and 2017 work to date. Appropriate sections have been included for some the significant intercepts recorded from the 20 and 2017 drilling. 2018 holes have been drawn on sections a provided in the relevant ASX releases 	rce 14. ed of 16
Balanced reporting	 Where comprehensive reporting of all Exploration Results is not practicable, reporting of both low and high grades and/or widths should be practiced to avoid misleading reporting of Exploration Results. Exploration results have not previously be reported in the public domain by Aston as t previous company was privately listed. All results reported on by Aeon are considered to accurate and reflective of the mineralised systematical being drill tested. 	he be

Other substantive exploration data	 Other exploration data, if meaningful and material, should be reported including (but not limited to): geological observations; geophysical survey results; geochemical survey results; bulk samples – size and method of treatment; metallurgical test results; bulk density, groundwater, geotechnical and rock characteristics; potential deleterious or contaminating substances. Aeon believes that the results and data provided give a meaning and material reflection of the geological lithologies and structure being tested at Walford Creek. Metallurgical test work both undertaken and continuing shows that acceptable levels of mineralisation for all the important elements can be satisfactorily extracted for Walford mineralisation. It should be noted that this metallurgical test work is ongoing.
Further work	 The nature and scale of planned further work (eg tests for lateral extensions or large-scale step-out drilling). Diagrams clearly highlighting the areas of possible extensions, including the main geological interpretations and future drilling areas, provided this information is not commercially sensitive. Aeon's future exploration will focus on upgrading and expanding upon the current Measure, Indicated and Inferred Resource Estimates at the Walford Creek Prospect, through further drilling within and immediately outside the resource area.

Section 3 Estimation and Reporting of Mineral Resources

(Criteria listed in section 1, and where relevant in section 2, also apply to this section. This section will be updated again for the new resource information in February 2019)

Criteria	JORC Code explanation	Commentary
Database integrity	 Measures taken to ensure that data has not been corrupted by, for example, transcription or keying errors, between its initial collection and its use for Mineral Resource 	 All relevant data were entered into an H&SC Access database where various validation checks were performed including duplicate

- estimation purposes.
- Data validation procedures used.
- entries, sample overlap, unusual assay values and missing data.
- Data linked to Surpac for wireframing, block model creation and resource reporting.
- Visual reviews of data were conducted to confirm consistency in logging and drillhole trajectories.
- Assessment of the data confirms that it is suitable for resource estimation.

Site visits

- Comment on any site visits undertaken by the Competent Person and the outcome of those visits.
- If no site visits have been undertaken indicate why this is the case.
- Simon Tear of H&SC completed a site visit to the property and Mt Isa core handling facility during the May 2016 drilling. Visit included review of core for 6 holes.
- Simon Tear H&SC visited in 2012 the project's core handling facility in Mt Isa and reviewed 5 diamond drillholes from the AML 2012 drilling.

Geological interpretation

- Confidence in (or conversely, the uncertainty of) the geological interpretation of the mineral deposit.
- Nature of the data used and of any assumptions made.
- The effect, if any, of alternative interpretations on Mineral Resource estimation.
- The use of geology in guiding and controlling Mineral Resource estimation.
- The factors affecting continuity both of grade and geology.

- The Walford Creek Deposit is characterised by several different mineralisation styles dependent on the host rock and stratigraphic position.
- Primary base metal mineralisation is hosted in relatively flat lying sedimentary units. Sulphide mineralisation is dominant. The new resource estimates are primarily focussed on distinct, higher grade copper mineralisation related to specific stratigraphic hosts and proximity to the Fish River Fault
- A detailed stratigraphic reconstruction has been completed noting minor fault structures as splays and parallel faults to the main Fish River Fault.
- Some oxidation of mineralisation has occurred with possible supergene enrichment noted for the PY1 and Dolomite unit ("DOL") zones.
- Mineralisation wireframes were designed on a nominal 0.15% Cu cutoff grade and geological criteria including host lithology and stratigraphical relationship,

- structural position, oxidation and geological sense.
- 3D wireframes and surfaces constructed include: updated mineral zones for copper for the PY1 Unit, the DOL Unit and the PY3 Unit, Fish River Fault, Chert Marker, BOPO and BOCO.
- Wireframe extrapolation is 25m to 50m beyond the last drillhole; termination of wireframes is generally due to a lack of copper grades and/or data.
- The geological interpretation has also included the definition of cobalt mineralisation as an enveloping mineral unit to the copper lodes. A nominal 150ppm cobalt cut was used in conjunction with silver grades and geological sense.
- The Amy deposit, to the immediate west of the western end of the Marley deposit, comprises very obviously PY3 mineralisation.
- The existing interpretation honours all the available data; an alternative interpretation is unlikely to have a significant impact on the resource estimates.

Dimensions

 The extent and variability of the Mineral Resource expressed as length (along strike or otherwise), plan width, and depth below surface to the upper and lower limits of the Mineral Resource.

- Mineralisation can be modelled for 3.3km of strike length, with a range of down dip widths of 40 to 60m. The mineral lenses are part of a 160m thick variably mineralised sedimentary sequence. The individual mineral lodes have thicknesses ranging from 2m to 60m.
- The depths below surface to the top of the mineralisation vary for the different lodes but an approximate overall range is from 25m to 35m for the uppermost lode and 100 to 230m for the lowermost lode.
- The Amy deposit has a strike length of some 6km. Down dip extent ranges between 30 and 60m with thickness averaging 20-25m. Depth to the top of mineralisation is in the 350 to 550m range.

Estimation and modelling techniques

- The nature and appropriateness of the estimation technique(s) applied and key assumptions, including treatment of extreme grade values, domaining, interpolation parameters and maximum distance of extrapolation from data points. If a computer assisted estimation method was chosen include a description of computer software and parameters used.
- The availability of check estimates, previous estimates and/or mine production records and whether the Mineral Resource estimate takes appropriate account of such data.
- The assumptions made regarding recovery of by-products.
- Estimation of deleterious elements or other non-grade variables of economic significance (eg sulphur for acid mine drainage characterisation).
- In the case of block model interpolation, the block size in relation to the average sample spacing and the search employed.
- Any assumptions behind modelling of selective mining units.
- Any assumptions about correlation between variables.
- Description of how the geological interpretation was used to control the resource estimates.
- Discussion of basis for using or not using grade cutting or capping.
- The process of validation, the checking process used, the comparison of model data to drill hole data, and use of reconciliation data if available.

- Mineral wireframes and geological surfaces are based on interpretations completed on sections with strings snapped to drill holes.
- Surpac mining software was used for the interpretation and block model reporting. The GS3M software was used for block grade interpolation.
- Wireframes were used to control the composite selection and the loading of subsequently modelled data into the block model.
- Geostatistics were performed for copper, lead, zinc, silver, cobalt, iron, sulphur, calculated pyrite, arsenic, cadmium and bismuth within individual mineralised lenses. A set of calculated pyrite content values was created from the base metal, iron & sulphur assays.
- Correlation between the main economic elements was weak indicating possible mineral zonation, which is not an uncommon feature with the type of mineralisation.
- Drillhole spacing ranges along strike from 25 to 50m and 30-80m on section.
- Parent block sizes were 10m in the X (east) direction, 5m in the Y (north) direction and 5m in the Z (RL) direction with no sub-blocking.
- Ordinary Kriging estimation method was used.
- 6,558 1m composites for the 5 copper lodes were extracted from the drillhole database constrained by the mineral wireframes residuals of <0.5m were discarded.
- Copper was modelled within the copper lode wireframes and for the peripheral zones (10,590 1m composites) within the overall cobalt mineral wireframes. The remaining elements ie Pb, Zn, Ag, Co, As, Bi, Fe, S and a calculated pyrite value were modelled as 1m composites (17,015) within the overall cobalt mineral wireframes

- No top cutting was applied; the coefficients of variation for the relevant composite datasets suggest that the data is not sufficiently skewed or unstructured to warrant top cutting.
- 6 estimation search passes were used for all mineral lodes with an increasing search radius and decreasing number of data points.
- Search size: 30 by 20 by 7.5m (Measured), 60 by 40 by 15m (Indicated) to 100m by 80m by 20m (Inferred) with 12 minimum data decreasing to 6 and finally to 3
- The first and second passes used an octant based search where at least 4 octants had to be estimated; the remaining passes used a 2 octant based search.
- Variography was modest in all zones mainly due to a lack of drilling, particularly in the down dip direction in combination with localised thinness of some of the mineral zones and subtle undulations in the host stratigraphy.
 - Search ellipses were orientated to follow the strike, dip and plunge trend of the individual units. 1 search domain was used for PY1, 9 search domains were used for the DOL units whilst 13 search domains were used for the PY3 unit.
- Model validation has consisted of visual comparison of block grades and composite values and indicated a reasonable match. Comparison of summary statistics for block grades and composite values has indicated a small risk of overestimation of grade for certain elements for certain lodes usually in the Inferred category but with no consistent pattern.
- There are relatively limited changes from the January 2018 H&SC global resource estimates for the Vardy and Marley Zones and this provides a good level of confidence in the resource estimates and their

		classification.
Moisture	 Whether the tonnages are estimated on a dry basis or with natural moisture, and the method of determination of the moisture content. 	 Tonnages are estimated on a dry weight basis.
Cut-off • parameters	The basis of the adopted cut-off grade(s) or quality parameters applied.	 Resource estimates have been reported at a 0.5% copper cut off for block centroids within the relevant copper lode wireframe. The cut-off grade at which the resource is quoted reflects the intended bulk-mining approach.
Mining factors or assumptions	Assumptions made regarding possible mining methods, minimum mining dimensions and internal (or, if applicable, external) mining dilution. It is always necessary as part of the process of determining reasonable prospects for eventual economic extraction to consider potential mining methods, but the assumptions made regarding mining methods and parameters when estimating Mineral Resources may not always be rigorous. Where this is the case, this should be reported with an explanation of the basis of the mining assumptions made.	 H&SC's understanding based or information supplied by Aeon is for an open pit mining scenario. The proposed mining method will be a truck shovel operation for the upper mineralisation in the PY3 and DOL lodes. Minimum mining dimensions are the parent block size of 10x5x5m. The current assumptions for the mining dilution (open pit and underground) and recovery for the open pit mine are 5% dilution and 95% recovery There is also the potential for an underground transverse retreat up hole bench stoping to target the lower PY3 mineral zone Geotechnical studies for both open pit mining and the selected underground mining method are currently at a PFS level. Pit hydrology has been investigated and incorporated into the mine design.
Metallurgical factors or assumptions	The basis for assumptions or predictions regarding metallurgical amenability. It is always necessary as part of the process of determining reasonable prospects for eventual economic extraction to consider potential metallurgical methods, but the assumptions regarding metallurgical treatment processes and parameters made when reporting	 Significant metallurgical testwork has been completed on the project This includes floatation for Cu, Pb, Zr and a roast & leach for the pyrite containing cobalt / Ag. This information was used to produce the PEA published in April 2017. A more detailed round of locked cycle, variability, roast and leach

Mineral Resources may not always be rigorous. Where this is the case, this should be reported with an explanation of the basis of the metallurgical assumptions made.

- testwork was in progress during compilation of resource estimates.
- There is some evidence of metal zonation for Cu, Pb, Zn & Ag. The dominant minerals are chalcopyrite, galena & sphalerite for copper, lead and zinc respectively.
- Mineralogical testwork has identified that a majority of the cobalt resides within distinctive types of pyrite and is not necessarily linked to copper grades.
- Metal recoveries are likely to be of industry norm.
- The deposit type is similar to Mt Isa style.

Environmental factors or assumptions

- Assumptions made regarding possible waste and process residue disposal options. It is always necessary as part of the process of determining reasonable prospects for eventual economic extraction to consider the potential environmental impacts of the mining and processing operation. While at this stage the determination of potential environmental impacts, particularly for a greenfields project, may not always be well advanced, the status of early consideration of these potential environmental impacts should be reported. Where these aspects have not been considered this should be reported with an explanation of the environmental assumptions made.
- Baseline studies by Aeon are currently in progress
- The area contains large flat areas suitable for waste dumps and tailings facilities.
- No large river systems pass through the area.
- Water courses are generally restricted.
- There are abundant carbonate rocks, the Walford Dolomite, in the vicinity to provide material for control of any acid mine drainage.

Bulk density

- Whether assumed or determined. If assumed, the basis for the assumptions. If determined, the method used, whether wet or dry, the frequency of the measurements, the nature, size and representativeness of the samples.
- The bulk density for bulk material must have been measured by methods that adequately account for void spaces (vugs, porosity, etc), moisture and differences between rock and alteration zones within the deposit.
- Discuss assumptions for bulk density estimates used in the evaluation

- 7801 samples were generated from single 10cm pieces of core that had SG values determined using the "Archimedes Principle" on a dry weight basis (weight in air/weight in water method).
- Some localised vuggy material may have an overstated density due to samples not sealed in wax prior to measuring the weight in water.
- Density grade interpolation for the sedimentary package was undertaken using the Inverse Distance Squared method on the 7,801 samples derived from the

pr	rocess of the different materials.	•	drillhole database. Five sub-divisions were created with hard boundaries, namely surface cover, complete oxidation, partial oxidation, fresh Fish River Fault hangingwall and footwall. Several search passes were used with expanding search radii and decreasing number of data points in order to interpolate density grades for as much of the deposit as possible. Any remaining blocks with a metal grade within the mineral wireframes but no density value were allocated default values derived from a density data analysis. Similar search domains as for the metal grade interpolation were used to control the density modelling.
M cc • W be re es cc ar di • W	the basis for the classification of the lineral Resources into varying confidence categories. Whether appropriate account has been taken of all relevant factors (ie clative confidence in tonnage/grade stimations, reliability of input data, confidence in continuity of geology and metal values, quality, quantity and distribution of the data). Whether the result appropriately effects the Competent Person's view of the deposit.	•	Mineral resources have been classified on the estimation search pass category subject to assessment of other impacting factors such as drillhole spacing (variography), core handling and sampling procedures, QAQC outcomes, density measurements, geological model and previous resource estimates. Initially the search pass category for the copper lodes was reviewed with the observation of a 'spotted dog' effect particularly at the margins of the lodes. To counteract this H&SC used the search pass categories for the entire cobalt mineralisation dataset. The classification appropriately reflects the Competent Person's view of the deposit.
	ne results of any audits or reviews of lineral Resource estimates.	•	An internal check model has been completed by H&SC using dynamic interpolation of the composites, both constrained by the copper wireframes and unconstrained. A reported difference of <5% was achieved
	here appropriate a statement of the elative accuracy and confidence level	•	The Mineral Resources have been classified using the search pass

accuracy/ confidence

in the Mineral Resource estimate using an approach or procedure deemed appropriate by the Competent Person. For example, the application of statistical or geostatistical procedures to quantify the relative accuracy of the resource within stated confidence limits, or, if such an approach is not deemed appropriate, a qualitative discussion of the factors that could affect the relative accuracy and confidence of the estimate.

- The statement should specify whether it relates to global or local estimates, and, if local, state the relevant tonnages, which should be relevant to technical and economic evaluation.
 Documentation should include assumptions made and the procedures used.
- These statements of relative accuracy and confidence of the estimate should be compared with production data, where available.

- category for the cobalt mineralisation with Pass 1 = Measured, Pass 2 = Indicated and Passes 3 to 6 = Inferred
- An additional qualitative assessment of a number of factors including the complexity of mineralisation (including metal zonation), variography (data point spacing), the drillhole spacing, QA/QC data has also been included.
- The Mineral Resource estimates are considered to be accurate globally, but there is some uncertainty in the local estimates due to the current drillhole spacing and local geological complexities.
- The geological understanding has been substantially improved with the Aeon drilling campaign.
- No mining of the deposit has taken place so no production data is available for comparison.

