11 February 2022



STEP-OUT DRILLING IDENTIFIES POTENTIAL VARDY REPEAT AT LE MANS ZONE

Highlights:

- Assay results for the 2021 step-out drilling west of Marley (Le Mans zone) have been received.
- Results demonstrate potential for thick mineralisation continuing in the PY1 unit, some 150 metres along strike from the existing Marley mineral resource boundary.
- Results provide an immediate high priority target for the 2022 drilling, where the copper zone adjacent to the Fish River Fault is planned to be tested.
- Further exploration success along strike readily capable of incorporation into the mining schedule.
- Significant key intercepts¹ located over 50 metres from the Fish River Fault include:
 - WFDH522 intersected

60m at 0.49% CuEq in PY1 from 288mincluding8m at 1.16% CuEq from 309malso including4m at 0.99% CuEq from 344malso including4m at 0.96% CuEq from 325m

Aeon Metals Limited (ASX: AML) (**Aeon** or the **Company**) is pleased to provide an update on the exploration drilling completed in the 2021 field program at its Walford Creek Copper-Cobalt Project (**Walford Creek Project**) in north-west Queensland. All assay results from the 2021 drilling have now been received.

Three drill holes were completed as part of the 2021 drill program to assess the potential for further mineralisation west of the existing Marley zone, which will henceforth be referred to as the Le Mans zone. This step-out drilling has demonstrated the previously unrecognised presence of continued mineralisation within the PY1 unit, with a 60 metre periphery zone intersected over 50 metres away from the Fish River Fault.

The Walford Creek geological model, based on the extensive drilling completed to date, anticipates a continuation of the high grade mineralisation within the PY1 adjacent to the fault along the entire 1.6 km strike of this untested zone. Drilling of the Le Mans zone is expected to be a high priority for the 2022 drilling season.

Aeon Managing Director and CEO, Dr Fred Hess, commented:

"Aeon is delighted to confirm the potential for the extension of mineralisation directly adjacent to the existing resource at Marley.

"Using the extensive drilling and geophysical knowledge gathered at Walford Creek, our geological model is able to direct our exploration targeting with great accuracy and the intercepts discussed in

Aeon Metals Ltd ABN 91 121 964 725 Level 7, 88 Pitt Street, Sydney, NSW 2000, Australia

PO Box 8155, Gold Coast MC. Qld 9726, Australia T: +61 2 9232 2298 E: info@aeonmetals.com.au W: aeonmetals.com.au

 $^{^1\,}$ See page 6 of this release for relevant CuEq calculation methodology.



the release confirm its utility. Armed with a proven geological model, we are very confident that further value can be added by continuing exploration in the 2022 field season along the fault.

"The Aeon operations team are now planning the 2022 exploration drilling campaign, scheduled to begin in May. The results generated at the Le Mans zone ensure that it is to be a priority focus of this campaign, with the program intent to demonstrate the full extent of Walford Creek as a prolific mineralised system."

Target Summary

The existing mineral resources at Walford Creek are currently confined to three deposit areas located on the southern side of the regional Fish River Fault. Mineralisation occurs extensively within two distinct stratigraphic units (PY1 and PY3) and is recognised in the under-explored Walford Dolomite. The higher tenor copper and cobalt mineralisation occurs directly adjacent to the fault and typically extends out a further 25 metres away from it. Base metal and lower grade copper and cobalt mineralisation form a halo (periphery zone) around the higher tenor mineralisation and typically extends out over 100 metres from the fault, see Figure 1.

The mineral resources currently consist of the wellstudied Vardy and adjacent Marley resource, and the lesser studied Amy deposit.

A gap in historic drilling occurs between the western end of Marley, and the eastern end of Amy with approximately 1.6 km tested by only 2 drill holes. This area is known as the Le Mans zone, see Figure 2.

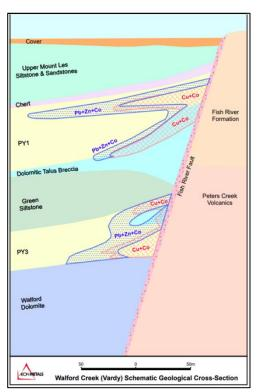


Figure 1: Walford Creek mineralisation model

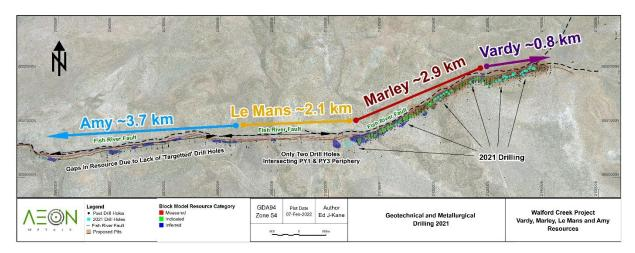


Figure 2: Distribution of the 2021 drilling in relation to the Amy, Marley and Vardy deposits, and the Le Mans prospect area



H&S Consultants published an Exploration Target for the PY3 horizon at Le Mans where insufficient exploration existed to define a Mineral Resource in the 2021 Updated Mineral Resource estimate for Walford Creek (see Aeon ASX release dated 19 April 2021, *Walford Creek Resource Update*).

The Exploration Target for the PY3 mineralised unit at Le Mans was 2 to 4 Mt @ 1.1 - 1.5% Cu, 1.1 - 2.0% Pb, 0.5 - 1.6% Zn, 30 - 60 ppm Ag and 0.11 - 0.2% Co (2 to 4 Mt @ 1.8 - 3.1% CuEq¹). However, no estimate was placed on the potential for PY1 mineralisation, which was the primary target for the three drill holes being reported in this release.

The Exploration Target potential quantities and grades are conceptual in nature and there has been insufficient exploration to estimate a Mineral Resource. It is uncertain if further exploration will result in the estimation of a Mineral Resource. The Exploration Target is not being reported as part of any Mineral Resource.

Results

Drilling at the Le Mans zone has identified the presence of a 60 metre thick mineralised sequence within the upper PY1 unit. A full table of significant results, along with cross sections can be found in Table 2 and Figures 3 and 4. The geological model developed at Walford Creek highlights the potential for a continuation of mineralisation adjacent to the fault. The geological model, as depicted in Figure 1, also highlights the tangential extent of peripheral or halo mineralisation away from the fault which can extend beyond 100 metres in places. The presence of lower tenor mineralisation at greater distances from the fault is a strongly correlated indication of higher tenor mineralisation closer to the fault. An example of this is provided in the cross sections of Figures 3 and 4, where initial drilling from Le Mans is compared to sections 213550mE and 213230mE within the Vardy Deposit.

At Vardy 313550mE, drillhole WFDD202 intercepted 20 metres at 0.52% CuEq, around 55 metres from the Fish River Fault in PY1. Subsequent drilling 25 metres from the fault intersected 60 metres at 1.79% CuEq.

At Vardy 312320mE, drillhole WFDD265 intercepted 22 metres at 0.44% CuEq, around 100 metres from the Fish River Fault in PY1. Subsequent drilling 25 metres from the fault intersected 84 metres at 1.54% CuEq in drillhole WFPD139. Additionally on the same section, drillhole WFDH494 intercepted 13 metres at 0.55% CuEq, around 43 metres from the Fish River Fault in PY3. Drilling within 25 metres of the fault returned 43 metres at 1.85% CuEq in hole WFDD265, and 25.4 metres at 2.40% CuEq in hole WFDH416.

According to the geological model, these initial Le Mans drill holes have intersected the periphery zone of halo mineralisation. The geological model suggests that high tenor mineralisation will occur closer to the fault. Follow up drill holes targeting the region closer to the fault is therefore considered a high priority for the 2022 field season.



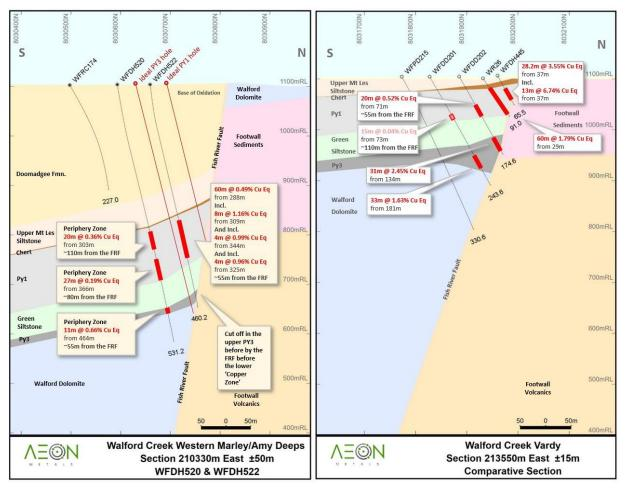


Figure 3: 2021 drilling of peripheral PY1 and PY3 zone at Le Mans with proposed 2022 drilling shown, compared to Vardy section 213550mE

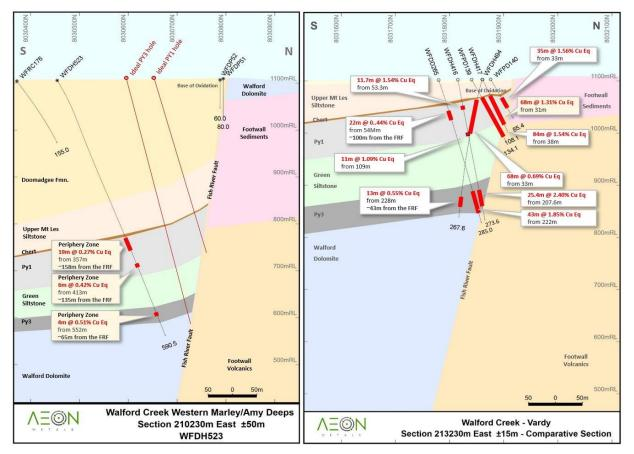


Figure 4: 2021 drilling of peripheral PY1 and PY3 zone at Le Mans with proposed 2022 drilling shown, compared to Vardy section



The thickness of mineralisation observed, coupled with its favourable proximity to the mine stope designs for the PY3 extraction at the adjacent Marley zone, suggests that this zone has strong potential to be readily mined as an extension to the Marley underground mine plan. This target is considered to be one of high priority due to its potential to add further mine life and value to the existing project development plan. A long section is provided in Figure 5 showing the relative location to the existing Mineral Resource. Using the proven Walford Creek mineralisation model, combined with the revised geometry of the Fish River Fault derived from the recent drilling, planning is now underway to systematically target and test the continuity of this mineralisation along the Le Mans zone, toward the known mineralisation to the west at Amy.

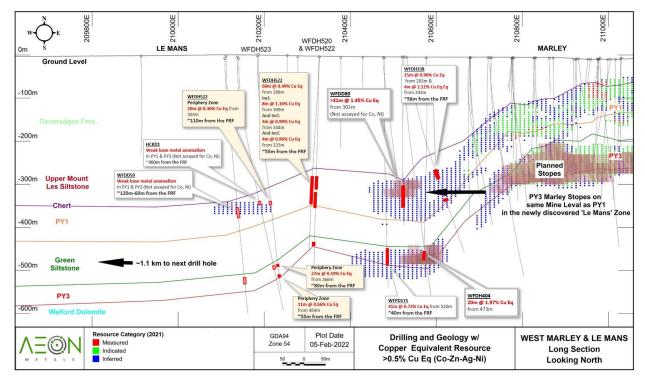


Figure 5: Long section of the Le Mans prospect relative to the Marley resouce, showing showing historic and new drilling results from within the periphery zone at the Le Mans prospect.

Hole No.	Easting	Northing	AZI	Dip	Intersect		CuEq	From	То	Cu	Co	Pb	Zn	Ni	Ag
Hole No.	Easting	Northing	degrees	degrees	m		Calc %	m	m	%	%	%	%	ppm	g/t
WFDH520	210328	8030593	350	-80	Peripheral Zone - Pb Zn ~110m from the FRF	20.0	0.36	303.0	323.0	0.01	0.02	1.33	0.39	136	20
					Peripheral Zone - Pb Zn ~80m from the FRF	27.0	0.19	366.0	393.0	0.06	0.02	0.04	0.31	106	1
					Peripheral Zone - ~55m from the FRF	11.0	0.66	464.0	475.0	0.05	0.03	0.44	1.57	116	7
WFDH522	210328	8030659	350	-80	60.0		0.49	288.0	348.0	0.02	0.03	0.16	0.86	160	14
					Incl.	8.0	1.16	309.0	317.0	0.00	0.04	0.37	2.92	228	17
					Incl.	4.0	0.99	344.0	348.0	0.07	0.07	0.07	1.73	344	15
					Incl.	4.0	0.96	325.0	329.0	0.01	0.03	0.22	2.51	204	9
WFDH523	210185	8030455		-60	Peripheral Zone - Pb Zn ~158m from the FRF	19.0	0.27	357.0	376.0	0.00	0.12	0.32	0.25	92	20
					Peripheral Zone - Pb Zn ~135m from the FRF	6.0	0.42	413.0	419.0	0.00	0.04	0.05	0.75	202	0
					Peripheral Zone - ~65m from the FRF	4.0	0.51	552.0	556.0	0.25	0.05	0.02	0.07	0	4

Table 1: 2021 drilling assays results of peripheral PY1 zone at Le Mans

Results are reported in recovered copper equivalent (**CuEq**) to account for the revised processing flow sheet as published in the Walford Creek Project Revised Scoping Study (see Aeon ASX release dated 30 June 2021). Recovered CuEq intercepts have been calculated using the recovery and metal price assumptions utilised in the Scoping Study (see Table 2) and according to the following equation:



CuEq = Copper grade * copper recovery +

Zinc grade * zinc recovery * zinc price / copper price +

Cobalt grade * cobalt recovery * cobalt price / copper price +

Silver grade * silver recovery * silver price / copper price +

Nickel grade * nickel recovery * nickel price / copper price

Metal	USD/lb	Comments	Recovery assumptions after processing of bulk composite
Copper	4.54		95%
Lead	1.00	Assumption not recovered	0%
Zinc	1.36		92%
Cobalt	20.42		79%
Nickel	8.16		76%
Silver	27.00		82%

Table 2: Copper equivalent calculation parameters

** The individual metal values where CuEq has been shown on the cross sections for historic holes can be found reported in previous ASX releases. The same formula and parameters have been applied to calculate these grades as were used the 2021 results.

2021 Walford Creek 2021 Drilling Overview

On 30 June 2021, Aeon announced the completion of a Scoping Study on the Walford Creek Project which highlighted the potential to develop a long life, major mining project focussed on producing a portfolio of battery metals headed by copper and cobalt (see Aeon ASX release dated 30 June 2021, *Walford Creek Revised Scoping Study Results*). This study formed the basis for directing the 2021 field program at the Walford Creek Project.

A metallurgical sample collection program was split between the Vardy and Marley zones, while the Amy zone was excluded (see Figure 1). Limited geotechnical holes and exploration drilling were also conducted. The program commenced with a single, multi-purpose drill rig operating on double shift from 3 June 2021. A second rig was added on 18 September 2021.

A total of 46 new drill holes were completed during the 2021 drilling program plus an additional diamond tail to a historic drill hole. This represents a total of 8,951 metres of drilling. Results from all drilling have now been released.

This ASX release has been authorised by the Aeon Board:

For more information, please contact:

Investors

Media

Dr. Fred Hess Managing Director & CEO info@aeonmetals.com.au Michael Vaughan Fivemark Partners +61 422 602 720



ABOUT AEON METALS

Aeon Metals Limited (**Aeon**) is an Australian based mineral exploration and development company listed on the Australian Securities Exchange (ASX: AML). Aeon holds a 100% ownership interest in the Walford Creek Copper-Cobalt Project (**Walford Creek Project**) located in north-west Queensland, approximately 340km to the north north-west of Mount Isa.

A Pre-Feasibility Study on the Walford Creek Project is targeted for completion in Q1 2022.

Aeon's vision: making a difference – creating sustainable value by delivering key metals driving the low carbon future.

Appendix 1: Competent Person's Statement

The information in this report that relates to Exploration Results for the Walford Creek Deposit is based on information compiled Mr Andrew Moorhouse who is a Member of the Australian Institute of Geoscientists and who has sufficient experience relevant to the style of mineralisation and type of deposit under consideration and to the activity which he is undertaking to qualify as a Competent Person as defined in the 2012 Edition of the Australasian Code for Reporting of Exploration Results, Mineral Resources and Ore Reserves (the "JORC Code"). Mr Moorhouse is a full-time employee of AEON Metals Limited and consents to the inclusion in the presentation of the Exploration Targets and Exploration Results in the form and context in which they appear.

Appendix 2: JORC Code, 2012 Edition – Table 1 Walford Creek

Section 1 Sampling Techniques and Data

Criteria	JORC Code explanation	Commentary
Sampling techniques	 Nature and quality of sampling (e.g. cut channels, random chips, or specific specialised industry standard measurement tools appropriate to the minerals under investigation, such as down hole gamma sondes, or handheld XRF instruments, etc). These examples should not be taken as limiting the broad meaning of sampling. Include reference to measures taken to ensure sample representivity and the appropriate calibration of any measurement tools or systems used. Aspects of the determination of mineralisation that are Material to the Public Report. In cases where 'industry standard' work has been done this would be relatively simple (e.g., 'reverse circulation drilling was used to obtain 1 m samples from which 3 kg was pulverised to produce a 30 g charge for fire assay'). In other cases, more explanation may be required, such as where there is coarse gold that has inherent sampling problems. Unusual commodities or mineralisation types (e.g., submarine nodules) may warrant disclosure of 	 WMC: 1986-1994 completed diamond core and RC drilling on nominal 400 x 40m grid spacing. The holes were generally drilled vertically to appropriately target the stratabound Pb-Zn mineralisation. Sampling procedures were in line with industry standards of the day (as documented in historic reports); all RC drilling was sampled at 1m intervals and drill core was split/sawn into approximately 1m half-core samples. All samples were analysed in-house by Atomic Absorption Spectrometry. Copper Strike: 2004-2005 RC drilling was completed to infill the existing grid by WMC. RC drilling was used to obtain continuous 1m samples. Dry samples were split at the rig and wet samples speared. Approximately 2kg samples were weighed, dried, crushed and pulverised at a commercial laboratory for analysis by four-acid digest with an ICP finish. Aston to Aeon: 2010-2018 infill and extension diamond drilling with some RC precollars; good quality predominantly HQ core was obtained from which 1m sawn half-core samples were collected and weighed, dried, crushed and pulverised at a commercial laboratory for analysis by four-acid digest with an ICP finish. Drill core and RC sample recoveries were recorded in the database. All above grade (termed Ore Grade) were assayed as such via OG62 four-acid digest by ALS. Drill core sample recoveries were recorded in the database. 2016 saw metallurgical samples taken using quarter cut HQ core and limited PQ. Aeon 2018: Genalysis Laboratory was used. Technique employed 4-acid digest with ICP finish and ore grade via four-acid digest (termed 4AH/OE by Intertek Genalysis). Aeon 2019 and 2021: ALS used and is employing a 4-acid digest with ICP finish and ore grade via four-acid digest (termed 4AH/OE by Intertek Genalysis). Aeon 2019 and 2021: ALS used and is employing a 4-acid digest with ICP finish and ore grade via four-acid digest (termed 4AH/OE by Intertek Genalysis). Where RC sampling has been undertaken, mostl



Criteria	JORC Code explanation	Commentary
	detailed information.	
Drilling techniques	• Drill type (e.g., core, reverse circulation, open-hole hammer, rotary air blast, auger, Bangka, sonic, etc) and details (e.g., core diameter, triple or standard tube, depth of diamond tails, face-sampling bit or other type, whether core is oriented and if so, by what method, etc).	 1986 to 1994 WMC: 45 Diamond holes 12,735m & 49 RC holes 3,678m; NQ & minor BQ Diamond drilling and RC, no mention of core orientation in any historic WMC report. 2004 to 2005 Copper Strike: 30 Reverse Circulation ("RC") holes 3,162m; RC drilling bit type/size not reported by CSE. 2010 to 2012 Aston Metals: 92 Diamond holes 14,929m; HQ Triple Tube Diamond drilling with some RC pre-collars. Core oriented, where possible, by Reflex ACT tool and structural data recorded in the database. 2014 Aeon Metals Limited: 19 RC, RCDD and DD (Diamond) holes completed for 9021m. HQ Triple Tube Diamond drilling with some RC pre-collars. Core oriented, where possible, by Reflex ACT 111 tool and structural data recorded in the database. 2016 to 2019 Aeon Metals Limited;
		• Reverse Circulation (5.5-inch hammer bit) and Diamond Drilling (HQ Triple tube and minor PQ). Core oriented, where possible, by Reflex ACT 111 tool and structural data recorded in the database.
		• 2016 = 4030m - 28 holes
		• 2017 = 6865.65m - 48 holes
		• 2018 = 36032m – 147 holes
		• 2019 = 13481.15m – 60 holes
		• 2021 Aeon Metals Limited (as at 19/10/2021) total 8951 metres for 46 holes consisting of;
		• 5.5-Inch RC pre-collar = 1639m
		• PQ3 = 1638m
		• HQ3 = 5674m
Drill sample recovery	 Method of recording and assessing core and chip sample recoveries and results assessed. Measures taken to maximise sample recovery and ensure representative 	 WMC: No known written record (however, any core loss intervals were recorded graphically in geological logs). Copper Strike: No written record. Copper strike have noted some areas of poor sample recovery through mineralised zones due to high water pressure, but noted that grades were comparable to



Criteria	JORC Code explanation	Commentary
	 nature of the samples. Whether a relationship exists between sample recovery and grade and whether sample bias may have occurred due to preferential loss/gain of fine/coarse material. 	 WMC diamond drilling and therefore assumed any bias based on drilling technique and / or sample type was low. Aston and Aeon Metals: HQ Triple Tube drilling to improve recovery. Generally, >90%; lower recoveries can in some cases be associated with higher mineral grades attributed to hydrothermal brecciation & dissolution in the Dolomite Unit rather than drilling or sampling practice. 2014 recoveries are considered to be better than 2012 recoveries. 2016 recoveries are considered the same or better than 2014. Shallow holes close to the fault generally have poorer recoveries. Recoveries of samples in the 2017, 2018, 2019 and 2021 have been similar and are considered good with greater than 90% in 90% of all drilling. There is a minor inverse relationship between sample recovery and grade, this however is due to brecciation and dissolution rather than sample bias.
Logging	 Whether core and chip samples have been geologically and geotechnically logged to a level of detail to support appropriate Mineral Resource estimation, mining studies and metallurgical studies. Whether logging is qualitative or quantitative in nature. Core (or costean, channel, etc) photography. The total length and percentage of the relevant intersections logged. 	 WMC: Detailed hard-copy lithological logging of all holes transcribed by AML into an Access Database with a full set of logging codes acquired from BHP Billiton. Core photographs were taken but could not be recovered from the data archives. A few core photographs were made available to AML as scans. Copper Strike: Digital logging of all holes loaded into AML's Access database with a full set of logging codes acquired from Copper Strike. No chip tray photographs were made available. Aston and Aeon: Detailed digital geological and geotechnical logging of all holes with a full set of logging codes transcribed into an Access database; full set of core photographs. All logging has been converted to quantitative codes in the Access database. Some geotechnical logging of diamond drill core undertaken in both 2018 and again in 2019 for geotechnical assessment for integration into mining studies. All relevant intersections were logged.
Sub-sampling techniques and sample preparation	 If core, whether cut or sawn and whether quarter, half or all core taken. If non-core, whether riffled, tube sampled, rotary split, etc and whether sampled wet or dry. For all sample types, the nature, quality and appropriateness of the sample preparation technique. 	 WMC: Split/sawn half core under geological control and no record for RC; 1m RC samples and half core samples of typically 1m, but as small as 0.25m sent for in-house lab assay. Copper Strike: Dry RC samples were riffle split and wet samples speared; 1m samples (of approximately 2kg) sent to commercial laboratory with appropriate sample prep process. Aston and Aeon: Company procedures for core handling documented in a flow sheet; sawn half core under geological control; 1m samples sent to commercial laboratory with appropriate sample prep. Company procedure for RC sample handling documented in flow-sheet; bulk 1m samples in most cases rotary split from rig with only some riffle split; sample dried, crushed and pulverised to



Criteria	JORC Code explanation	Commentary
	 Quality control procedures adopted for all sub-sampling stages to maximise representivity of samples. Measures taken to ensure that the sampling is representative of the in- situ material collected, including for instance results for field duplicate/second-half sampling. Whether sample sizes are appropriate to the grain size of the material being sampled. 	 appropriate levels; use of field duplicates and quarter core checks were completed and indicated comparable results with the original samples. In 2016 PQ and HQ core were collected for metallurgical samples. Sawn half core was submitted for metallurgical testing, from mineralised intervals, with the remaining half core sawn and quarter section samples sent for multi-element analysis at ALS. Ongoing gathering of metallurgical sample has continued in 2017, 2018, 2019 and 2021 where mineralised intercepts encountered. All sampling methods and sample sizes are deemed appropriate. Sampling in 2017, 2018, 2019 and 2021 conducted in the same manner as previous years.
Quality of assay data and laboratory tests	 The nature, quality and appropriateness of the assaying and laboratory procedures used and whether the technique is considered partial or total. For geophysical tools, spectrometers, handheld XRF instruments, etc, the parameters used in determining the analysis including instrument make and model, reading times, calibrations factors applied and their derivation, etc. Nature of quality control procedures adopted (e.g. standards, blanks, duplicates, external laboratory checks) and whether acceptable levels of accuracy (i.e. lack of bias) and precision have been established. 	 WMC: In-house analysis by Atomic Absorption Spectrometry (digest recorded as PBKRS) as cited in annual reports of the day by WMC. The relevant QA/QC was not reported and the drill core is no longer available. Copper Strike: Appropriate analytical method using a 4-acid digest with ICP finish with ore grade analysis for Cu, Pb, Zn & Ag. Assaying was carried out by ALS, an accredited laboratory. CSE did not make use of any standards or run duplicate samples for QA/QC. Aston metals drilled 4 HQ Triple Tube diamond core twin holes with comparable results. Aston and Aeon pre-2017: analytical procedure documented as a flow-sheet; Appropriate analytical method using a 4-acid digest with ICP finish. Ore grade analysis for Cu, Pb, Zn & Ag by OG62 method. Assaying was carried out by ALS, an accredited laboratory. Extensive QA/QC program with standards, blanks, laboratory duplicates & secondary lab checks. Acceptable outcomes. Aeon 2017 and 2018: analytical procedure documented as a flow-sheet; Appropriate analytical method using a 4-acid digest with ICP finish. Ore grade analysis, where appropriate, for Cu, Pb, Zn, Ag, S and as by 4AH/OE. Assaying was carried out by Intertek Genalysis in 2018, an accredited laboratory. 2019 and 2021 ALS acting as main assaying laboratory. Genalysis doing checks. Extensive QA/QC as above. All assay methods for both Aston and Aeon were appropriate at the time of undertaking. Aeon has continued to undertake QA/QC including undertaking check analysis at a secondary laboratory.



Criteria	JORC Code explanation	Commentary
Verification of sampling and assaying	 The verification of significant intersections by either independent or alternative company personnel. The use of twinned holes. Documentation of primary data, data entry procedures, data verification, data storage (physical and electronic) protocols. Discuss any adjustment to assay data. 	 WMC: Hardcopy sampling and assay data has been compared with recent drilling work by Aston and Aeon. Aeon considers the data reliability to be reasonable. Copper Strike: Aston twinned 4 CSE holes to assess grade repeatability and continuity; results are comparable. All samples were submitted to an accredited laboratory, ALS. 1 hole was removed from the database because the geological logging and assay results appeared significantly at odds with several surrounding holes. Aston: Site visit to review core confirms mineral intercepts; Twinned holes (4) to test RC drilling by Copper Strike; results are comparable. Aeon have core handling procedures as flow-sheets. Aeon: Site visit by H&SC to review core confirms mineral intercepts; Aeon using same core handling procedures, including similar data entry and logging as previous with same codes. Aeon database managed by Elemental Exploration Pty Ltd using GEOBANK with all final data stored off site. The spacing of drill holes is considered appropriate with closer spacing and in some cases crossing holes undertaken in 2018, 2019 and 2021 confirming grades in previous holes.
Location of data points	 Accuracy and quality of surveys used to locate drill holes (collar and down- hole surveys), trenches, mine workings and other locations used in Mineral Resource estimation. Specification of the grid system used. Quality and adequacy of topographic control. 	 WMC: Survey pickup of collar locations by EDM in 1992 and tied to the datum grid point at drillhole WFDD1. The precision of pickups was ±100mm with respect to the datum on average. Downhole survey method not recorded; database contains azimuth and dip readings every 30-50m. Copper Strike: Drill hole location and orientation data determined by CSE staff. Collars were buried and therefore validation by subsequent Companies was not possible. Downhole survey methods were not recorded; database contains azimuth and dip readings based on collar and end of hole measurement. Aston: DGPS on all AML holes in MGA94 Zone 54 grid projection by MH Lodewyk Surveyors, Mount Isa. AML also had WMC drill hole collar locations validated by DGPS with good accuracy. Down hole surveys were taken every 30m by REFLEX, EZI-SHOT. A detailed Digital Elevation Model (DEM) was generated by David McInnes, consulting geophysicist, as part of the process of developing the 2010 3D geological model. The DEM was generated using a combination of data from the drillhole collars (DGPS), the WMC Gravity survey (with a 3cm accuracy), with variable data point spacing of 100x100m – 500x500m, and high-resolution satellite data with an estimated 80m accuracy. Aeon: DGPS on all previous Aeon drill holes in MGA94 Zone 54 grid projection by MH Lodewyk Surveyors, Mount Isa in September 2014. 2016, 2017, 2018, 2019 and part of 2021 holes have been picked up by DGPS by D Ericson at



Criteria	JORC Code explanation	Commentary
		 Diverse Surveyors, Mt Isa – remaining 2021 holes will be surveyed at the end of the campaign. Down hole surveys were generally taken every 30m by REFLEX (ACT 111) EZI-SHOT or as ground conditions permitted. 2018, Aeon commissioned ANC to carry out a Digital Terrain Model (DTM) over the Vardy and Marley deposits. 2018 Seismic Survey, shot points and geophone locations were surveyed by RPS using GDA 94, MGA Zone 55.
Data spacing and distribution	 Data spacing for reporting of Exploration Results. Whether the data spacing, and distribution is sufficient to establish the degree of geological and grade continuity appropriate for the Mineral Resource and Ore Reserve estimation procedure(s) and classifications applied. Whether sample compositing has been applied. 	 Drillhole section spacing is 25m to 50m in the eastern section of the deposit becoming 100m or greater in the west. On section spacing is approximately between 20m to 80m. 100m spacing is appropriate for geological continuity, 50m spacing allows for reasonable assessment of grade continuity. 25m by 20m can lead to measured status depending on continuity of both geology and grade. Some holes have encroached closer than the nominal 25m by 20m due to hole deviation and also the necessity to relocate holes around geographical and or cultural features and or vegetation. Very limited sample compositing undertaken. 2018 Seismic, shot point and receiver spacing of 8m on a 160-channel nominal spread were the selected parameters based on geological variables.
Orientation of data in relation to geological structure	 Whether the orientation of sampling achieves unbiased sampling of possible structures and the extent to which this is known, considering the deposit type. If the relationship between the drilling orientation and the orientation of key mineralised structures is considered to have introduced a sampling bias, this should be assessed and reported if material. 	 Drilling generally achieved a high angle of intercept with the stratabound mineralisation but local variation due to folding has been logged. Any mineralisation related directly to structures with the same strike and dip of the Fish River Fault, has been intersected at a moderate angle. A broad alteration zone (with variable mineralisation) associated with both the stratabound mineral and the mineral proximal to the Fish River Fault has been intersected at reasonable angles. Drilling orientations are considered appropriate with no obvious bias. Holes have been steepened recent drilling of the deeper Py3 but the angle of intercept is still considered appropriate. 2018 Seismic, 5 lines were orientated north-south (perpendicular to structure) and 1 line east-west (along strike).
Sample security	 The measures taken to ensure sample security. 	 WMC: All assaying in-house. No documentation available on sample security. Copper Strike: All assaying completed by ALS Townsville. No documentation available on sample security.



Criteria	JORC Code explanation	Commentary
		 Aston and Aeon: RC chip samples in calico bags are sealed in polyweave bags. Drillcore is contained in lidded core trays, strapped down and transported by a dedicated truck to Mount Isa. The core is cut and sampled by company employees in the Mount Isa core yard and sent directly to ALS Mount Isa where assaying is completed. After analysis all samples are returned to Isa, stored in a lock up shed and digitally archived. Core is stored in Mount Isa in a lock up shed. Previously sections of massive sulphide were kept in secure cool storage. Aeon – recent core crush of -9mm has been kept in cryovac bags with a nitrogen flush prior to sealing. This is aimed at eliminating the requirement to use cold storage for the core. The remaining core is stacked on pallets and then plastic wrapped prior to storage in a covered shed out of the weather. Visual inspection of drill core continues to show that assay grades match mineral assay distribution. 2016, 2017, 2018, 2019 and 2021 Metallurgical samples comprised sawn quarter/half core completed at an appropriate facility in Mt Isa by Aeon personnel. Core was then bagged and cryovac using nitrogen to expel oxygen and then protected in Mt Isa prior to use in test work at other secure sites including at ALS. All drillcore in core trays is wrapped in plastic and strapped to pallets on site at Walford and before transport to Mt Isa by either Aeon personnel in appropriate vehicles or via the local transport company from Doomadgee. This transport of core is considered satisfactory.
Audits or reviews	 The results of any audits or reviews of sampling techniques and data. 	 WMC: Data transcribed from historic reports and subsequently validated by Aston with no material inconsistencies evident. Copper Strike: Supplied digital database checked by Aston against hard copy with no material discrepancies found. Aston: All data checked and validated prior to loading into the internal database by Aston geologists and external database managers. As part of the process of developing the geological model Aston reviewed all the recent and historic data and consider it suitable for the purposes of resource estimation. A QA/QC audit by ALS found no major discrepancies in the assay data. Aeon – all data now being received has undergone the same validation as used previously by Aston. A substantial QA/QC review has been completed by H&S Consultants as part of the resource estimate undertaken previously. QA/QC work continues to be undertaken as previous with check analysis undertaken a different laboratory.



Section 2 Reporting of Exploration Results

Criteria	JORC Code explanation	Commentary
Mineral tenement and land tenure status	 Type, reference name/number, location and ownership including agreements or material issues with third parties such as joint ventures, partnerships, overriding royalties, native title interests, historical sites, wilderness or national park and environmental settings. The security of the tenure held at the time of reporting along with any known impediments to obtaining a licence to operate in the area. 	 Walford Creek is located wholly within EPM 14220. The EPM is located 65km west-northwest of Doomadgee township and 340km north-northwest of Mount Isa. Following a transfer of title (dated 12 March 2013) EPM 14220 is held 100% by Aeon Walford Creek Limited formerly Aston Metals (Qld) Limited and the previous Joint Venture Agreements no longer apply. The tenement currently consists of 41 sub-blocks. The tenement is a granted Exploration Permit for Minerals and no known impediments exist. As it currently stands, no Native Title claim is in existence over EPM 14220, however AML continue to operate under the premises of the previous agreements negotiated with the Carpentaria Land Council Aboriginal Corporation "CLCAC" representing the Waanyi and Gangalidda-Garawa peoples and signed prior to commencement of exploration.
Exploration done by other parties	 Acknowledgment and appraisal of exploration by other parties. 	 Numerous companies have explored within the tenement area, largely concentrating on the discovery of a significant stratabound lead-zinc system. More recently, companies have been focused on targeting copper mineralisation in the hanging wall of the Fish River Fault. All exploration is considered to have been completed to a reasonable standard by experienced companies in a professional manner. Most exploration work has been appropriate but there are minor issues on historic documentation. Previous exploration of the Walford Creek Prospect is summarised below:
		• 1984-1996 WMC
		 Re-evaluation of the Walford Creek area resulting in a major exploration program targeting Pb-Zn mineralisation near the Fish River Fault: Systematic grid-based mapping, rock chip and soil sampling. Detailed Tempest EM and aeromagnetic survey; gravity survey, 600-line km of SIROTEM. 45 diamond and 49 percussion holes totalling approximately 16,500m of drilling on 400 and 800 m spaced drill hole fences. Isolated higher grade Pb-Zn-Cu-Ag intersections but no coherent economic Pb-Zn resource.



Criteria	JORC Code explanation	Commentary
		 Brief JV with MIMEX from 1995-1996. MIMEX completed CSAMT, EM and IP over 9 conceptual targets but no drilling.
		•
		• 2004-2006 Copper Strike
		 Exploration program targeting copper mineralisation at the Walford Creek Prospect in and along the Fish River Fault: A small RC drilling program was commenced in 2004 but curtailed prematurely due to the 2004-2005 wet season. A significant RC drill program was completed during 2005. 30 holes were drilled for a total of 3,162m, of which 60.7m was diamond cored. Estimation of an Inferred Mineral Resource for the Walford Creek Project of 6.5 million tonnes at 0.6% Cu, 1.6% Pb, 2.1% Zn, 25 g/t Ag and 0.07% Co.
		2010 to 2012 Aston Metals Limited
		 Exploration undertaken by Aston followed on from the targeting approach adopted by Copper Strike in drilling along the Fish River Fault to test both the SEDEX lens and the associated copper/cobalt mineralisation close to the fault. Aston Metals drilled a total of 92 Diamond holes 14,929m; HQ Triple Tube Diamond drilling with some RC pre-collars. The 2012 Indicated and Inferred Resources of 48.3 million tonnes at 0.39% Cu, 0.83% Pb, 0.88% Zn, 20.4 g/t Ag and 731 ppm Co.
		All subsequent work since June 2014 has been undertaken by Aeon Metals.
Geology	 Deposit type, geological setting, and style of mineralisation. 	• At the Walford Creek Prospect structurally controlled, vein/breccia hosted or replacement Cu \pm Co mineralisation, with minor Pb-Zn-Ag and stratabound, diagenetic Pb-Zn-Ag \pm Cu mineralisation, are hosted in dolomitic and argillaceous sediments of the Paleoproterozoic Fickling Group, forming part of the Lawn Hill Platform stratigraphic sequence, along the east-west to east-northeast trending, steeply south-dipping Fish River Fault.



Criteria	JORC Code explanation	Commentary
		 The mineralisation typically occurs as early diagenetic sphalerite-galena-(chalcopyrite) to late epigenetic chalcopyrite-(galena-sphalerite) associated with three stacked massive pyrite lenses and talus, hydrothermal and tectonic breccias in the hanging wall of the Fish River Fault. Mineralisation shows affinities to both early sediment-hosted SEDEX-type and late Mississippi Valley-type mineralisation styles. The wide diversity of mineralisation styles reflects multiple events in a long-lived reactivated structural setting that originated as a growth fault. Further interpretation of the geological model is ongoing and views will reflect the geological teams assessment as both the database grows in size and as the results are interpreted. Recent re-interpretation also shows strong analogies to some Zambian style sediment hosted copper deposits where elevated copper in association with high cobalt values is often a characteristic.
Drill hole Information	 A summary of all information material to the understanding of the exploration results including a tabulation of the following information for all Material drill holes: easting and northing of the drill hole collar elevation or RL (Reduced Level – elevation above sea level in metres) of the drill hole collar dip and azimuth of the hole down hole length and interception depth hole length. If the exclusion of this information is justified on the basis that the information is not Material and this exclusion does not detract from the understanding of the report, the Competent Person should clearly explain why this is the case. 	 Exploration results have not previously been reported in the public domain as Aston Metals, the previous company, was privately listed. Information on the pre-2016 drill holes is included in the 2015 Resource Estimate Report. Summary Information pertaining to the completed 2018 drilling holes is contained in previous ASX releases. Summary Information pertaining to the completed 2019 drilling is contained in the body of the relevant 2019 ASX releases. Summary Information pertaining to the completed 2021 drilling is contained in the body of the relevant 2019 ASX releases.



Criteria	JORC Code explanation	Con	nmentary			
Data aggregation methods	 In reporting Exploration Results, weighting averaging techniques, maximum and/or minimum grade truncations (e.g. cutting of high grades) and cut-off grades are usually Material and should be stated. Where aggregate intercepts incorporate short lengths of high-grade results and longer lengths of low grade results, the procedure used for such aggregation should be stated and some typical examples of such aggregations should be shown in detail. The assumptions used for any reporting of metal equivalent values should be clearly stated. 	•	Exploration results have not previously been reported in the public domain as Aston Metals, the previous company, was privately listed. Aeon has not undertaken any cutting of grades as it currently believes that all the grades received are an accurate reflection of the sampled interval. Aeon has maintained realistic intervals of dilution when stating mineralised intercepts, however further refinement of what are considered realistic mining widths will be understood following further resource calculations. Copper equivalent (CuEq) values have been used for 2021 drill hole results, reflecting the currently published processing flow sheet as per the 2021 scoping study (released 30/06/2021). The metal prices and assumed recovery parameters used for this are as follows:			
			Metal Prices	USD/lb	Comments	Recovery assumptions after processing of bulk composite
			Copper	4.54		95%
			Lead	1.0	Assumption not recovered	0%
			Zinc	1.36		92%
			Cobalt	20.42		79%
			Nickel	8.16		76%
		•	Silver	27		82%
Relationship between mineralisation widths and intercept lengths	 These relationships are particularly important in the reporting of Exploration Results. If the geometry of the mineralisation with respect to the drill hole angle is known, its nature should be reported. If it is not known and only the down hole lengths are reported, there should be a clear statement to this effect (e.g. 'down hole length, true width not known'). 		Exploration results have not previously been reported in the public domain as Aston Metals, the previous company, was privately listed. Drill hole angle relative to mineralisation has been a compromise to accommodate the flat-lying stratabound massive sulphide bodies with associated replacement breccias and the steeper dipping epigenetic mineralisation proximal to the Fish River Fault. Generally, the stratabound intercepts are closer to true width whereas epigenetic and/or overprinting mineralisation intercepts can be apparent widths depending on drill angle. This is modelled in the wireframes for the resource work.			
Diagrams	 Appropriate maps and sections (with scales) and tabulations of intercepts should be 	•	• Appropriate maps showing the nature and extent of the mineralisation are included in the 2013 Resource Estimation report by H&SC for all work prior to 2014.			



Criteria	JORC Code explanation	Commentary
	included for any significant discovery being reported These should include, but not be limited to a plan view of drill hole collar locations and appropriate sectional views.	 Appropriate maps and sections have been provided for the 2016 and 2017 work to date. Appropriate sections have been included for some of the significant intercepts recorded from the 2016, 2017, 2018 and 2019 drilling. 2021 holes have been drawn on sections and provided as an appendix in the relevant ASX releases
Balanced reporting	 Where comprehensive reporting of all Exploration Results is not practicable, representative reporting of both low and high grades and/or widths should be practiced to avoid misleading reporting of Exploration Results. 	 Exploration results have not previously been reported in the public domain by Aston as the previous company was privately listed. All results reported on by Aeon are considered to be accurate and reflective of the mineralised system being drill tested.
Other substantive exploration data	 Other exploration data, if meaningful and material, should be reported including (but not limited to): geological observations; geophysical survey results; geochemical survey results; bulk samples – size and method of treatment; metallurgical test results; bulk density, groundwater, geotechnical and rock characteristics; potential deleterious or contaminating substances. 	 Aeon believes that the results and data provided give a meaning and material reflection of the geological lithologies and structure being tested at Walford Creek. Metallurgical test work both undertaken continues to show that acceptable levels of mineralisation for all the important elements can be satisfactorily extracted from Walford Creek mineralisation. More definitive metallurgical test work is ongoing.
Further work	 The nature and scale of planned further work (e.g., tests for lateral extensions or depth extensions or large-scale step-out drilling). Diagrams clearly highlighting the areas of possible extensions, including the main geological interpretations and future drilling areas, provided this information is not commercially sensitive. 	 Aeon's future exploration will focus on upgrading and expanding upon the current Inferred and Indicated Resource Estimates along with exploring the broader prospective region for similar mineralisation style as at the Walford Creek Prospect, through further drilling.